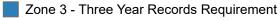
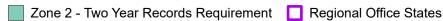
Springfield RO Relay Crop

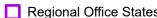
Written Agreement Record Requirements











This map depicts written agreement record requirement zones for relay crops. Insurance is available, by written agreement, in all of the contiguous United States. Counties without soybean actuarial documents must submit an XC type written agreement for the crop to be insurable.

Map Creation Date: December 06, 2023

Layer Credits: USDA, NOAA

Source: USDA Risk Management Agency Data Current Date: December 06, 2023

Map Projection: USA Contiguous Albers Equal Area Conic





The information displayed in this map is intended to serve as an aid in displaying data provided or stored by the Risk Management Agency. It does not modify, replace or supersede any USDA published policy provisions or procedures. Maps created by USDA Risk Management Agency are for spatial and visual context for depicting the basic information for "where". Maps are not considered a survey. General Reference Only.